# Monthly Weather Bulletin DECE

No. 284 **DECEMBER 2009** 



After a mild start, temperatures fell well below normal during the second half of the month- this picture was taken at The Lough in Cork on the 27th. (picture Irish Examiner)

## COLDEST DECEMBER FOR ALMOST 30 YEARS; WET IN EAST AND SOUTH

After relatively mild, wet and windy weather during the early part of December, there was a change to much colder conditions after midmonth, bringing severe frost and falls of snow in places. Mean air temperatures for the month were below normal everywhere, by around two

degrees generally. It was the coldest December for 28 years over most of the country and the coldest of any month since February 1986 at a few stations. Air and ground frost were severe in many places during the second half of the month, particularly around the Christmas period,



#### INSIDE



Christmas snow and icepage 2

Wind & Elements ..... 4
Marine & Pressure .. 5

Agmet /Lab	. 6
Diary	
Rainfall	10
Temperature	12
Sunshine	14
World weather	15
The weather of the year 2009	16
Wettest year for more th	an

50 years in places

Produced by Met Éireann, Glasnevin Hill, Dublin 9. Annual subscription 80 euro



For more informationtel: +353-1-8064260 fax: +353-1-8064216 climate.enquiries@met.ie www.met.ie/climate

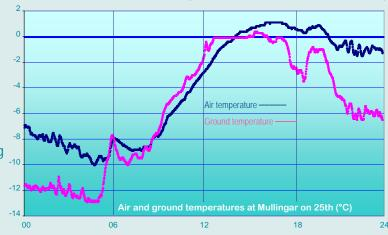
Notes on the tables and map showing location of stations appear in January issue when Mullingar measured its lowest December temperatures for many years. There was a total of between 22 and 27 ground frosts during the month at inland stations, compared with the normal range for December in these areas of between 13 and 17. Some heavy rainfall was recorded during the first and final weeks, but amounts were generally small at other times. Rainfall totals for the month were below normal at most western and northern stations and above normal elsewhere. There were falls of snow or sleet on several days during the second half of the month, especially in northern and


#### VERY COLD CHRISTMAS PERIOD

The Christmas period brought severe air and ground frost over most parts of the country, together with snowfalls in many places. The lowest temperatures of the month were recorded between the 23rd and 25th, when freezing fog affected inland areas in particular. Mullingar recorded an air temperature of -10.0°C and a grass minimum value of -13.0°C on the morning of the 25th (see chart right); this was the lowest air temperature for any month at the station since January

1982 and the lowest ground temperature there for December since 1950. Later that morning, a band of rain, sleet or snow moved eastwards across the country, bringing accumulations of snow over high ground. Pictured below are satellite images from the early afternoon of the 25th, as the band of precipitation lay over the east and north of Ireland. The visible image on the left shows the extent of lying snow over northern Britain. On the right is the same image but with thermal imaging added, showing the temperature of the cloud tops and much of the land area well below freezing, while the dark grey colour reflects a relatively warm sea.

(satellite images courtesy Wokingham Weather, www.woksat.info/wwp2.html)





upland areas. Most stations recorded between ten and 17 wetdays during the month (days with 1mm or more rainfall), but there were more than 20 wetdays in the west and southwest. Sunshine totals were above normal everywhere and were well above normal near Atlantic coasts. Most stations had their sunniest December since 2001.

**1st to 9th:** Atlantic weather systems were the dominant influence during this period, continuing the spell of very unsettled conditions since early November. Rain or showers were recorded each day, heaviest in southern and western areas. Temperatures were above normal with little or no air frost, while winds were strong throughout, between southwesterly and northwesterly in direction.

**10th to 18th:** Pressure rose over Ireland as an anticyclone intensified to the east, later drifting northwards. This brought the first spell of mainly dry weather over Ireland for several weeks. Wintry showers developed in coastal areas later in the period, but these were mostly light. Southerly winds at first backed northeasterly later in the period, bringing a drop in temperatures and allowing frost to become widespread. Many

days during this period were sunny, especially in western areas.

19th to 31st: Ireland lay in a very cold northerly airstream, later veering northeasterly. Wintry showers affected coastal areas on many days, with widespread falls of rain, sleet or snow in the periods 25th/26th and 29th/30th; some falls during this latter period of over 50mm resulted in flooding in places, accompanied by northeasterly gales. Temperatures were well below normal throughout, with severe frost between the 19th and 25th; freezing fog prevented daytime temperatures from rising above 0°C in some inland areas on the 23rd and 24th.

Wind and elements: Mean windspeeds for the month of between 7 and 13 knots (13 and 24km/h) were near normal for December. The month's strongest winds were on the 6th and 30th, with the highest gust of 58 knots (107km/h) recorded in places on both of these days. Snow fell on most days between the 17th and 31st, especially in northern areas, while hail was most widespread between the 19th and 22nd. Isolated thunderstorms were recorded on several days, but they were more widespread in northwestern areas on the 21st/22nd.

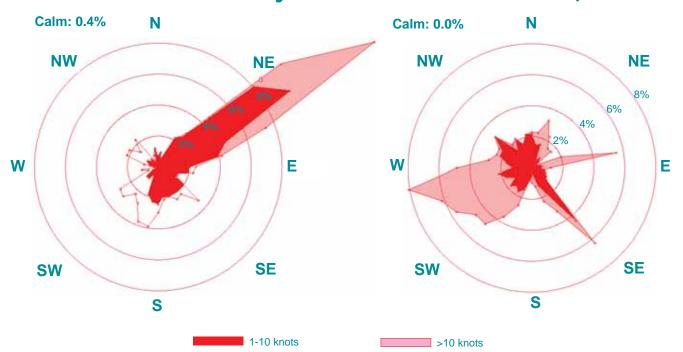


# Right By the end of the month, freezing conditions had caused ice to form on this fountain in Cork's Grand Parade. (picture Irish Examiner)

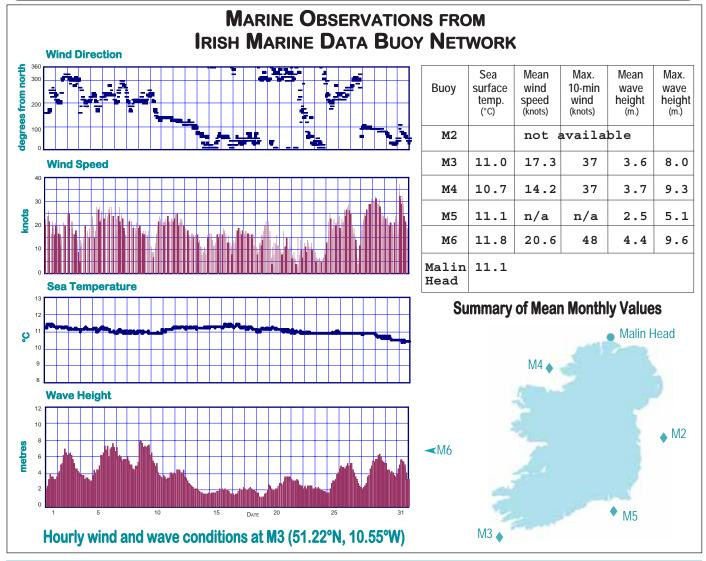
WIND (KNOTS)											ELEMENTS								
Mean speed									Hours with gale gusts	Snow	Snow Lying	Hail	Thunder	Fog					
6.8	160°	22	1/14	060°	37	31/0100	0	2	2										
6.0	060°	21	30/18	070°	35	30/1839	0	2	8										
8.2	050°	32	30/24	050°	47	30/2126	0	4	24	2	0	0	0	6					
13.0	150°	34	1/12	070°	46	30/2342	2	13	103										
	170°	34	5/16	070°	46	31/0009													
10.6	060°	34	31/02	070°	48	31/0117	1	8	36	3	1	0	0	6					
13.0	070°	47	30/16	220° 070°	58 58	6/1727 30/1610	3	13	109	7	0	6	1	0					
				0,70		00,1010													
11.3	070°	37	30/17	80°	52	30/1702	1	5	51	6	0	3	0	4					
9.7	080°	35	30/16	80°	55	30/1506	1	7	50	7	0	3	0	3					
			,																
9.6	070°	30	29/14	60°	52	31/0020	0	14	79	1	0	4	0	0					
	060°	30	31/01																
10.8	240°	34	6/15	70°	58	30/2023	1	17	131	8	0	11	2	0					
8.6	060°	27	30/23	50°	45	30/1903	0	5	17	11	10	1	0	14					
7.6	160°	27	1/12	160°	36	1/1249	0	1	6										
5.6	060°	21	30/15	50°	37	30/2223	0	1	8										
7.6	080°	23	30/23	80°	38	30/2347	0	5	17										
	speed  6.8  6.0  8.2  13.0  10.6  13.0  11.3  9.7  9.6  10.8  8.6  7.6  5.6	speed dir. s  6.8 160° 6.0 060° 8.2 050° 13.0 150° 170° 10.6 060° 13.0 070° 9.7 080° 9.6 070° 060° 10.8 240° 8.6 060° 7.6 160° 5.6 060°	speed         dir.         speed           6.8         160°         22           6.0         060°         21           8.2         050°         32           13.0         150°         34           170°         34           10.6         060°         34           13.0         070°         47           11.3         070°         37           9.7         080°         35           9.6         070°         30           060°         30           10.8         240°         34           8.6         060°         27           7.6         160°         27           5.6         060°         21	speed         dir.         speed         date/hour           6.8         160° 22         1/14           6.0         060° 21         30/18           8.2         050° 32         30/24           13.0         150° 34         1/12           170° 34         5/16           10.6         060° 34         31/02           13.0         070° 47         30/16           11.3         070° 37         30/17           9.7         080° 35         30/16           9.6         070° 30         29/14           060° 30         31/01           10.8         240° 34         6/15           8.6         060° 27         30/23           7.6         160° 27         1/12           5.6         060° 21         30/15	speed         dir.         speed         date/hour         dir.           6.8         160°         22         1/14         060°           6.0         060°         21         30/18         070°           8.2         050°         32         30/24         050°           13.0         150°         34         1/12         070°           10.6         060°         34         31/02         070°           13.0         070°         47         30/16         220°           070°         37         30/17         80°           9.7         080°         35         30/16         80°           9.6         070°         30         29/14         60°           9.6         070°         30         29/14         60°           8.6         060°         27         30/23         50°           7.6         160°         27         1/12         160°           5.6         060°         21         30/15         50°	speed         dir.         speed         date/hour         dir.         speed           6.8         160°         22         1/14         060°         37           6.0         060°         21         30/18         070°         35           8.2         050°         32         30/24         050°         47           13.0         150°         34         1/12         070°         46           10.6         060°         34         31/02         070°         48           13.0         070°         47         30/16         220°         58           11.3         070°         37         30/17         80°         52           9.7         080°         35         30/16         80°         55           9.6         070°         30         29/14         60°         52           9.6         070°         30         29/14         60°         52           9.6         060°         34         6/15         70°         58           8.6         060°         27         30/23         50°         45           7.6         160°         27         1/12         160° <t< td=""><td>speed         dir.         speed         date/hour         dir.         speed         date/time           6.8         160°         22         1/14         060°         37         31/0100           6.0         060°         21         30/18         070°         35         30/1839           8.2         050°         32         30/24         050°         47         30/2126           13.0         150°         34         1/12         070°         46         30/2342           170°         34         5/16         070°         46         31/0009           10.6         060°         34         31/02         070°         48         31/0117           13.0         070°         47         30/16         220°         58         6/1727           070°         58         30/1610           11.3         070°         37         30/17         80°         52         30/1702           9.7         080°         35         30/16         80°         55         30/1506           9.6         070°         30         29/14         60°         52         31/0020           10.8         240°         34</td><td>speed         dir.         speed         date/hour         dir.         speed         date/time         gales           6.8         160°         22         1/14         060°         37         31/0100         0           6.0         060°         21         30/18         070°         35         30/1839         0           8.2         050°         32         30/24         050°         47         30/2126         0           13.0         150°         34         1/12         070°         46         30/2342         2           170°         34         5/16         070°         46         31/0009         1           10.6         060°         34         31/02         070°         48         31/0117         1           13.0         070°         47         30/16         220°         58         6/1727         3           070°         37         30/16         80°         52         30/1702         1           9.7         080°         35         30/16         80°         52         31/0020         0           10.8         240°         34         6/15         70°         58         30/2023</td><td>speed         dir.         speed         date/hour         dir.         speed         date/time         gales         gales gale gusts           6.8         160°         22         1/14         060°         37         31/0100         0         2           6.0         060°         21         30/18         070°         35         30/1839         0         2           8.2         050°         32         30/24         050°         47         30/2126         0         4           13.0         150°         34         1/12         070°         46         30/2342         2         13           170°         34         5/16         070°         46         31/0009         1         8           13.0         070°         47         30/16         220°         58         6/1727         3         13           13.0         070°         47         30/16         220°         58         6/1727         3         13           13.0         070°         37         30/16         80°         52         30/1702         1         5           9.7         080°         35         30/16         80°         52</td><td>speed         dir.         speed         date/hour         dir.         speed         date/time         gales         gale gusts         gale gusts           6.8         160°         22         1/14         060°         37         31/0100         0         2         2           6.0         060°         21         30/18         070°         35         30/1839         0         2         8           8.2         050°         32         30/24         050°         47         30/2126         0         4         24           13.0         150°         34         1/12         070°         46         30/2342         2         13         103           10.6         060°         34         31/02         070°         46         31/0009         1         8         36           13.0         070°         47         30/16         220°         58         6/1727         3         13         109           11.3         070°         37         30/17         80°         52         30/1702         1         5         51           9.7         080°         35         30/16         80°         52         31/0020</td><td>speed         dir.         speed         date/hour         dir.         speed         date/time         gales         gale gusts         gale gusts         Snow           6.8         160°         22         1/14         060°         37         31/0100         0         2         2           6.0         060°         21         30/18         070°         35         30/1839         0         2         8           8.2         050°         32         30/24         050°         47         30/2126         0         4         24         2           13.0         150°         34         1/12         070°         46         30/2342         2         13         103           10.6         060°         34         31/02         070°         46         31/0009         1         8         36         3           13.0         070°         47         30/16         220°         58         6/1727         3         13         109         7           9.6         070°         37         30/17         80°         52         30/1702         1         5         51         6           9.7         080°         35<td>speed         dir.         speed         date/hour         dir.         speed         date/hour         gales         gale gusts         gale gusts         Snow         Snow Lying           6.8         160°         22         1/14         060°         37         31/0100         0         2         2         2           6.0         060°         21         30/18         070°         35         30/1839         0         2         8         2           8.2         050°         32         30/24         050°         47         30/2126         0         4         24         2         0           13.0         150°         34         1/12         070°         46         30/2342         2         13         103         &lt;</td><td>speed         dir.         speed         date/hour         dir.         speed         date/time         gales         gale gusts         gale gusts         Snow         Snow Lying         Hail           6.8         160°         22         1/14         060°         37         31/0100         0         2         2  <td>speed         dir.         speed         date/hour         dir.         speed date/time         gales         gale gusts         gale gusts         Snow         Snow Lying         Hail         Thunder           6.8         160°         22         1/14         060°         37         31/0100         0         2         2   <td< td=""></td<></td></td></td></t<>	speed         dir.         speed         date/hour         dir.         speed         date/time           6.8         160°         22         1/14         060°         37         31/0100           6.0         060°         21         30/18         070°         35         30/1839           8.2         050°         32         30/24         050°         47         30/2126           13.0         150°         34         1/12         070°         46         30/2342           170°         34         5/16         070°         46         31/0009           10.6         060°         34         31/02         070°         48         31/0117           13.0         070°         47         30/16         220°         58         6/1727           070°         58         30/1610           11.3         070°         37         30/17         80°         52         30/1702           9.7         080°         35         30/16         80°         55         30/1506           9.6         070°         30         29/14         60°         52         31/0020           10.8         240°         34	speed         dir.         speed         date/hour         dir.         speed         date/time         gales           6.8         160°         22         1/14         060°         37         31/0100         0           6.0         060°         21         30/18         070°         35         30/1839         0           8.2         050°         32         30/24         050°         47         30/2126         0           13.0         150°         34         1/12         070°         46         30/2342         2           170°         34         5/16         070°         46         31/0009         1           10.6         060°         34         31/02         070°         48         31/0117         1           13.0         070°         47         30/16         220°         58         6/1727         3           070°         37         30/16         80°         52         30/1702         1           9.7         080°         35         30/16         80°         52         31/0020         0           10.8         240°         34         6/15         70°         58         30/2023	speed         dir.         speed         date/hour         dir.         speed         date/time         gales         gales gale gusts           6.8         160°         22         1/14         060°         37         31/0100         0         2           6.0         060°         21         30/18         070°         35         30/1839         0         2           8.2         050°         32         30/24         050°         47         30/2126         0         4           13.0         150°         34         1/12         070°         46         30/2342         2         13           170°         34         5/16         070°         46         31/0009         1         8           13.0         070°         47         30/16         220°         58         6/1727         3         13           13.0         070°         47         30/16         220°         58         6/1727         3         13           13.0         070°         37         30/16         80°         52         30/1702         1         5           9.7         080°         35         30/16         80°         52	speed         dir.         speed         date/hour         dir.         speed         date/time         gales         gale gusts         gale gusts           6.8         160°         22         1/14         060°         37         31/0100         0         2         2           6.0         060°         21         30/18         070°         35         30/1839         0         2         8           8.2         050°         32         30/24         050°         47         30/2126         0         4         24           13.0         150°         34         1/12         070°         46         30/2342         2         13         103           10.6         060°         34         31/02         070°         46         31/0009         1         8         36           13.0         070°         47         30/16         220°         58         6/1727         3         13         109           11.3         070°         37         30/17         80°         52         30/1702         1         5         51           9.7         080°         35         30/16         80°         52         31/0020	speed         dir.         speed         date/hour         dir.         speed         date/time         gales         gale gusts         gale gusts         Snow           6.8         160°         22         1/14         060°         37         31/0100         0         2         2           6.0         060°         21         30/18         070°         35         30/1839         0         2         8           8.2         050°         32         30/24         050°         47         30/2126         0         4         24         2           13.0         150°         34         1/12         070°         46         30/2342         2         13         103           10.6         060°         34         31/02         070°         46         31/0009         1         8         36         3           13.0         070°         47         30/16         220°         58         6/1727         3         13         109         7           9.6         070°         37         30/17         80°         52         30/1702         1         5         51         6           9.7         080°         35 <td>speed         dir.         speed         date/hour         dir.         speed         date/hour         gales         gale gusts         gale gusts         Snow         Snow Lying           6.8         160°         22         1/14         060°         37         31/0100         0         2         2         2           6.0         060°         21         30/18         070°         35         30/1839         0         2         8         2           8.2         050°         32         30/24         050°         47         30/2126         0         4         24         2         0           13.0         150°         34         1/12         070°         46         30/2342         2         13         103         &lt;</td> <td>speed         dir.         speed         date/hour         dir.         speed         date/time         gales         gale gusts         gale gusts         Snow         Snow Lying         Hail           6.8         160°         22         1/14         060°         37         31/0100         0         2         2  <td>speed         dir.         speed         date/hour         dir.         speed date/time         gales         gale gusts         gale gusts         Snow         Snow Lying         Hail         Thunder           6.8         160°         22         1/14         060°         37         31/0100         0         2         2   <td< td=""></td<></td></td>	speed         dir.         speed         date/hour         dir.         speed         date/hour         gales         gale gusts         gale gusts         Snow         Snow Lying           6.8         160°         22         1/14         060°         37         31/0100         0         2         2         2           6.0         060°         21         30/18         070°         35         30/1839         0         2         8         2           8.2         050°         32         30/24         050°         47         30/2126         0         4         24         2         0           13.0         150°         34         1/12         070°         46         30/2342         2         13         103         <	speed         dir.         speed         date/hour         dir.         speed         date/time         gales         gale gusts         gale gusts         Snow         Snow Lying         Hail           6.8         160°         22         1/14         060°         37         31/0100         0         2         2 <td>speed         dir.         speed         date/hour         dir.         speed date/time         gales         gale gusts         gale gusts         Snow         Snow Lying         Hail         Thunder           6.8         160°         22         1/14         060°         37         31/0100         0         2         2   <td< td=""></td<></td>	speed         dir.         speed         date/hour         dir.         speed date/time         gales         gale gusts         gale gusts         Snow         Snow Lying         Hail         Thunder           6.8         160°         22         1/14         060°         37         31/0100         0         2         2 <td< td=""></td<>					

#### **Valentia Observatory**

#### **Dublin Airport**

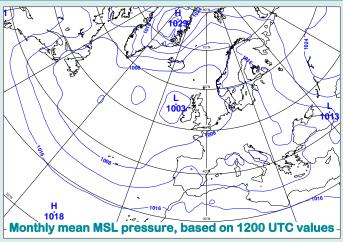


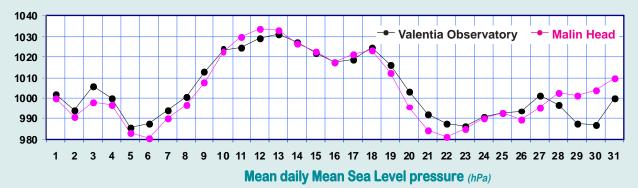
PERCENTAGE FREQUENCY OF WIND DIRECTION

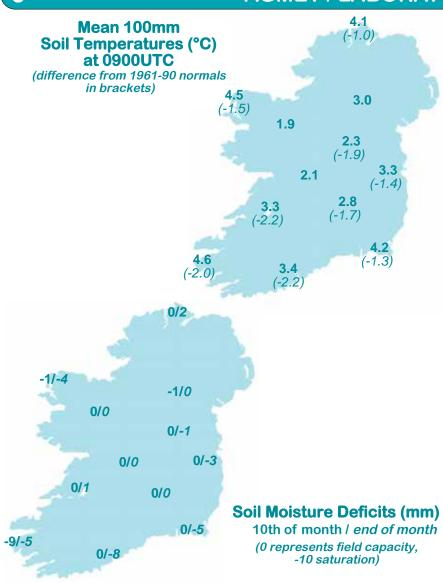


#### MEAN ATMOSPHERIC PRESSURE

Mean sea level pressure values for the month were almost uniform across the country, at around 1005hPa everywhere, between 4hPa and 7hPa below normal. Pressure was low at the beginning and end of the month, but rose well above normal around midmonth, when anticyclonic conditions dominated. The month's lowest pressure value of 974.1hPa was recorded at Belmullet on the 5th, while the highest value of the month, 1036.0hPa, was measured at Malin Head on both the 12th and 13th.

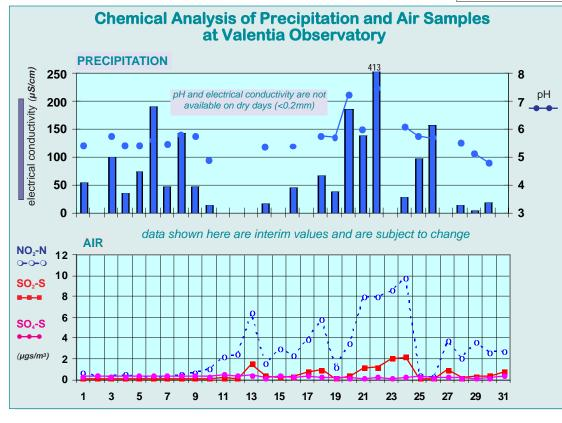






#### Soil Temperatures at 0900UTC

County/		°C	
Station	100mm	200mm	300mm
CO. CARLOW			
CARLOW (OAK PARK)	2.8	3.6	3.8
CO. CAVAN			
BALLYHAISE	3.0	4.2	5.0
CO. CLARE			
SHANNON AIRPORT	3.3	4.0	5.8
CARRON	4.5	1.0	4.7
CO. CORK			
ROCHE'S POINT	4.5	5.7	6.1
FERMOY (MOORE PARK)	4.3	5.0	5.4
MOOREPARK	3.8	4.5	5.3
CORK AIRPORT	3.4	4.5	6.1
SHERKIN ISLAND	6.6	7.1	7.6
BALLINCURRIG (PEAFIELD)	3.3	3.4	5.3
CO. DONEGAL	3.3	3.4	٥.5
MALIN HEAD	<i>1</i> 1	5.8	7.3
CO. DUBLIN	4.1	3.0	7.5
OUBLIN (PHOENIX PARK)	2.3	3.7	4.9
OUBLIN AIRPORT	2.3		4.4
ASEMENT AERODROME	3.3		
CO. KERRY	3.3	4.3	5.4
VALENTIA OBSERVATORY	4.6	5.6	7 0
	4.6	5.6	7.0
CO. LIMERICK	2 1	2 0	
OUNT RUSSELL	3.1	3.8	
CO. MAYO			
BELMULLET	4.5	5.4	6.2
STRAIDE	3.1		
KNOCK AIRPORT	1.9	2.9	4.9
CO. MEATH			
WARRENSTOWN	2.3	3.5	4.0
CO. TIPPERARY			
GURTEEN	2.1	2.6	3.6
FETHARD (PARSONSHILL)	3.3	4.0	
CO. WATERFORD			
DUNGARVAN (CARRIGLEA)		4.2	4.7
CO. WESTMEATH			
MULLINGAR	2.3	3.4	4.5
CO. WEXFORD			
JOHNSTOWN CASTLE	4.2	5.0	5.2
JOHN F. KENNEDY PARK	3.1	3.9	6.0
CLONROCHE (KNOXTOWN)	3.8	5.0	5.8



Acid rain occurs when pollutants combine with moisture in the air to form sulphuric or nitric acid. pH is the simplest way of measuring the acidity of precipitation. Usually pH of 7.00 is considered neutral but this is not the case in rainfall samples. Pure water in the atmosphere has an equilibrium pH value of 5.65 at 20°C owing to carbon dioxide in the air dissolving to form carbonic acid. Any value below pH 5.65 is considered acid while any value above is considered alkaline.

Sulphur dioxide and sulphate in air contribute to the formation of sulphuric acid; nitrate in air contributes to the formation of nitric acid.

Conductivity measures the total ion activity in the rainfall, i.e. the higher the conductivity the greater the number of ions present.

10-DAY VALUES FOR AGROMETEOROLO		R	RAIN (MI	FALL					T	EMF	PER	ATL	JRE (	(°C)					1	SHINE URS)
Station Station	period	amount	% of average	rain days wet days	mean max.	mean min.	mean daily	diff. from average	lowest min.	date	days with air frost	degree days > 4.4°C	degree days > 10.0°C	lowest "grass-min."	date	days with ground frost	mean 10cm at 0900h	mean 30cm at 0900h	total no. of hours	% of average
Co. Cavan Cavan (Loreto)	1-10 11-20 21-end month	30.3 8.1 26.2 <b>64.6</b>	- - -	8 7 2 2 4 3 <b>14 12</b>	2.6	2.6 -1.7 -3.2 -0.9	5.6 2.2 -0.3 <b>2.4</b>	-	-1.9 -4.6 -7.1	25	2 6 9 <b>17</b>	18 8 0 <b>26</b>	1 0 0 1		1 20 25 <b>25</b>	4 8 10 <b>22</b>	- - -	- - -	11.2 11.4 9.7 32.3	- - -
Co. Cork Fermoy	1-10 11-20 21-end month	48.7 1.6 30.0 <b>80.3</b>	- - - 74	10 9 3 0 4 4 17 13	4.2	2.9 -0.4 -2.9 <b>-0.2</b>	6.7 3.1 0.7 <b>3.4</b>	- - - -2.4	-1.4 -2.8 -7.0 -7.0	25	2 6 8 <b>16</b>	28 9 3 <b>40</b>	2 0 0 <b>2</b>	-2.6 -3.5 -8.2 -8.2		4 9 10 <b>23</b>	6.2 4.9 2.1 <b>4.3</b>	6.9 6.1 3.4 <b>5.4</b>	15.6 21.1 13.5 50.2	- - - 123
Co. Donegal Glenties	1-10 11-20 21-end month	60.1 16.7 11.6 88.4	- - - 58	9 8 7 6 7 6 <b>23 20</b>	8.9 6.8 3.2 <b>6.2</b>	2.6 0.3 -2.2 <b>0.2</b>	5.8 3.6 0.5 <b>3.2</b>	- - -2.0	-1.9 -3.1 -7.7 <b>-7.7</b>	25	2 7 8 <b>17</b>	19 10 0 <b>30</b>	0 0 0 <b>0</b>	-9.8	1 14 25 <b>25</b>	5 8 11 <b>24</b>	- - -	- - -	- - -	- - -
Co. Kerry Ardfert	1-10 11-20 21-end month	48.6 11.3 79.6 <b>139.5</b>	- - -	10 10 5 4 9 8 <b>24 22</b>		4.6 -1.2 -0.5 <b>0.9</b>	7.6 2.8 1.7 <b>3.9</b>	- - -2.8	-0.4 -4.9 -4.3 <b>-4.9</b>	24	1 8 6 <b>15</b>	34 10 3 <b>46</b>	2 0 0 <b>2</b>		1 19 24 <b>19</b>	2 8 11 <b>21</b>	-	- - -	15.0 15.0 16.5 <b>46.5</b>	-
Co. Monaghan Carrickmacross	1-10 11-20 21-end month	35.8 2.9 22.3 <b>61.0</b>	- - - 68	9 7 4 1 4 3 <b>17 11</b>	3.1	1.4 -0.9 -3.9 <b>-1.2</b>	5.0 2.7 -0.4 <b>2.3</b>	-	-3.5 -4.6 -7.6	25	3 5 9 <b>17</b>	16 7 1 <b>24</b>	1 0 0 1		1 19 25 <b>25</b>	5 8 10 <b>23</b>	- - -	- - -	- - -	- - -
Co. Waterford Dungarvan	1-10 11-20 21-end month	70.7 1.2 69.6 <b>141.5</b>	- - -	9 8 1 1 8 7 <b>18 16</b>	10.5 7.0 5.1 <b>7.5</b>	3.0 1.2 -2.2 <b>0.6</b>	6.8 4.1 1.5 <b>4.1</b>	- - - -2.1	-6.5	25	3 3 8 <b>14</b>	29 11 4 <b>44</b>	3 0 0 <b>3</b>	-3.5 -4.7 -7.1 <b>-7.1</b>		3 6 8 <b>17</b>	- - -	6.4 5.4 2.4 <b>4.7</b>	15.4 27.4 14.1 <b>56.9</b>	-
Co. Wexford J.F.K. Park	1-10 11-20 21-end month	60.6 0.9 77.4 138.9	- - - 132	8 8 2 0 7 6 <b>17 14</b>	9.9 6.5 4.1 <b>6.7</b>	2.9 1.4 -1.7 <b>0.8</b>	6.4 4.0 1.2 3.8	- - -2.5	-1.4 -2.6 -4.0 <b>-4.0</b>	25	2 3 9 <b>14</b>	25 9 1 <b>35</b>	1 0 0 <b>1</b>	-5.1 -6.0 -7.2 <b>-7.2</b>	24	6 8 9 <b>23</b>	4.9 3.5 1.2 <b>3.1</b>	7.6 6.9 3.9 <b>6.0</b>	17.5 19.3 18.8 <b>55.6</b>	-

MEASURED F		al Evapo Soil Mo			P.E.)
County/ Station	Period	P.E. (mm) Amount		Soil Moisture ( Accum'ltd Deficit	,
Co. Kerry					
	1-10	18.9	-	0	76
Valentia Obs.	11-20	8.3	-	0	19
	21-end	9.4	-	0	62
	month	36.6			
Co. Wexford					
	1-10				
Johnstown Castle	11-20		not	available	
	21-end				
	month				

MONTH	ILY EVAPORATION (	MM) FROM C	CLASS A PAN
County	Station	Monthly Rainfall <i>(mm)</i>	Monthly Evaporation <i>(mm)</i>
Cork	Fermoy (Moorepark)	80.3	4.6
Kerry	Valentia Observatory	186.4	26.4
Kerry	North Kerry Landfill	169.1	1.3
Mayo	Newport (Furnace)	133.8	0.3
Offaly	Derrygreenagh	76.8	0.1
Waterford	Dungarvan (Carriglea)	141.5	0.5
Wexford	J.F.K. Park	138.9	4.8

P.E.	(Penman)	GLO	BAL SOL	AR RADIA	ATION
Station	total(mm)	1st-10th	, ,	,	Total
Co.Carlow					
Carlow (Oak Park)*	7	19.36	18.69	19.14	57.19
Co.Cavan					
Ballyhaise*	5	15.06	17.34	18.62	51.02
Co.Clare					
Shannon Airport	9	global	solar rad	iation valu	es for
Co.Cork		station	ıs marked *	are provis	sional
Cork Airport	7				
Roche's Point*		21.50	28.87	26.20	76.57
Co.Donegal					
Malin Head	8	14.87	14.52	15.01	44.40
Co.Dublin					
Dublin Airport	9	19.72	17.63	21.23	58.58
Casement Aerodrome	8				
Co Kerry					
Valentia Obs.	17	19.71	28.97	25.22	73.90
Co.Mayo					
Belmullet	11	18.76	19.65	18.36	56.77
Knock Airport	5				
Co.Tipperary					
Gurteen*	6	19.08	21.14	19.94	60.16
Co.Westmeath					
Mullingar*	4	18.62	23.08	19.63	61.33
Co.Wexford					
Johnstown Castle*	10	19.49	18.44	22.14	60.07

**Tuesday 1st:** Rain in the south and southwest early in the morning, heavy in places. The rain gradually moved northeastwards, affecting all areas, finally clearing the northeast by the evening. Just the odd sunny spell, mainly in the northwest. Some mist developed during the night with a slight ground frost in the midlands. Winds were strong and gusty, southeasterly.

Rainfall: 1 to 24mm, heaviest at Valentia, 1mm at Dublin Airport

Temperature: max. 7°C to 12°C, min. -2°C to 6°C, ground temperatures down to

-7°C in the east

Sunshine: nil to 1 hour, sunniest at Belmullet

**Wednesday 2nd:** Scattered showers in the west overnight spread eastwards in the morning, clearing the east coast during the afternoon. Some sunny spells during the day, mainly in the northwest, generally overcast elsewhere. Winds were strong and gusty, variable in direction.

Rainfall: nil to 10mm, heaviest at Belmullet, nil at Malin Head

**Temperature:** max. 8°C to 11°C, min. 3°C to 8°C, ground temperatures down to -1°C at Claremorris

Sunshine: 1 to 4 hours, sunniest at Belmullet, 1 hour at Malin Head

**Thursday 3rd:** Rain, heaviest in parts of Ulster, moved eastwards overnight. Showers followed, affecting all areas during the morning. Sunny spells also, particularly in the east. Cold by evening with a slight to sharp ground frost in places. Winds were variable, strong and gusty, easing by evening.

Rainfall: nil to 5mm, heaviest at Belmullet, nil at Casement Aerodrome

**Temperature:** max. 5°C to 9°C, min. 0°C to 5°C, ground temperatures down to -5°C at Mullingar

Sunshine: trace to 6 hours, sunniest at Dublin Airport, trace at Valentia

**Friday 4th:** A very cold night with severe ground frost, leading to icy roads in places. Dull and overcast generally with rain or drizzle throughout. Heavy rain moved into the southwest during the afternoon and spread northeastwards during the night. Winds were light to moderate, variable in direction.

Rainfall: 2 to 15mm, heaviest at Johnstown Castle, 2mm at Claremorris

Temperature: max. 9°C to 12°C, min. -2°C to 8°C, ground temperatures down to

-6°C at Mullingar **Sunshine:** nil to <1 hour

**Saturday 5th:** Outbreaks of rain overnight, heavy at times, clearing most parts by morning. Rain moved into the southwest by mid-morning and spread quickly northeastwards over the rest of the country, heaviest in the south. Sunny spells in northern areas during the morning. Generally dry by midnight. Winds were southerly, light to moderate, increasing fresh to strong and gusty.

Rainfall: 2 to 23mm, heaviest at Valentia, 2mm at Casement Aerodrome Temperature: max. 10°C to 12°C, min. 2°C to 8°C, ground temperatures

down to -1°C at Belmullet

Sunshine: nil to trace generally, 3 hours at Malin Head

**Sunday 6th:** Some showers in the west overnight. The showers increased during the morning and afternoon, some of them heavy in Connacht and Ulster. Sunny in the east, cloudier further west. Winds were generally moderate, south or southwesterly, stronger in the west and north.

Rainfall: nil to 5mm, heaviest at Claremorris, nil at Dublin Airport

**Temperature:** max. 7°C to 10°C, min. 3°C to 7°C, ground temperatures below zero at Carlow (Oak Park)

Sunshine: <1 to 4 hours, sunniest in the east, <1 hour at Malin Head

**Monday 7th:** Heavy showers in the southeast during the early hours. Towards morning, a spell of heavy rain moved into the west, becoming lighter as it crossed the country. Some sunny spells in the south and west. Mostly dry countrywide by early evening. Winds were moderate southerly, veering westerly and increasing fresh in the west, decreasing southwesterly by evening.

Rainfall: 1 to 15mm, heaviest at Belmullet, 1mm at Dublin Airport
Temperature: max. 7°C to 10°C, min. 2°C to 5°C, ground temperatures

below zero at Carlow (Oak Park) and Mullingar

Sunshine: trace to 4 hours, sunniest at Cork Airport, trace at Malin Head

**Tuesday 8th:** Generally dry overnight. Rain developed along the southwest coast and spread across most of the country during the morning, continuing in many areas during the early afternoon. Generally overcast, a few sunny breaks in the southwest. A clearance in the west spread to all areas after dark. Winds were strong and gusty, south to southwesterly in direction.

Rainfall: trace to 12mm, heaviest at Valentia, trace at Casement Aerodrome Temperature: max. 10°C to 13°C, min. 3°C to 8°C, ground temperatures

down to -1°C at Carlow (Oak Park)

Sunshine: nil to 2 hours, sunniest at Valentia

**Wednesday 9th:** Bands of showery rain crossed the country from northwest to southeast during the morning and afternoon, becoming dry by evening. Dull in the south and southwest, broken sunshine elsewhere. Winds were southerly, moderate to strong, becoming light by evening.

Rainfall: trace to 8mm, heaviest at Valentia, trace at Malin Head Temperature: max. 8°C to 12°C, min. 3°C to 7°C, ground temperatures

down to -1°C at Claremorris

Sunshine: nil to 4 hours, sunniest at Belmullet, nil at Cork Airport

**Thursday 10th:** A dry day generally, apart from some isolated showers in the west. Sunny spells in most parts during the morning, becoming overcast in the afternoon. Rain moved in over the west by late evening, giving some heavy falls in the southwest. Winds were variable, light to moderate with occasional gusts. **Rainfall:** nil to 1mm generally, 9mm at Valentia

Temperature: max. 6°C to 12°C, min. 0°C to 5°C, ground temperatures

down to -4°C at Mullingar

Sunshine: 1 to 5 hours, sunniest at Shannon Airport, 1 hour at Valentia

**Friday 11th:** Rain in the west, moving northeastwards across the country overnight. Becoming dry in all parts by noon. Just a few sunny spells, mainly in the east. Winds were moderate, southeasterly in direction.

Rainfall: nil to 5mm, heaviest at Valentia, nil in the east

Temperature: max. 8°C to 12°C, min. 3°C to 10°C, ground temperatures

down to -3°C at Casement Aerodrome

Sunshine: nil to 1 hour, sunniest at Casement Aerodrome, nil at Cork Airport

**Saturday 12th:** Overnight fog lingered in some western areas until around midday, however, it was a generally dry day with sunny spells. Becoming very cold after dark, with frost developing quickly away from southern coastal areas. Winds were variable, light to moderate.

Rainfall: nil to trace

Temperature: max. 5°C to 11°C, min. -2°C to 7°C, ground temperatures

down to -6°C at Casement Aerodrome

Sunshine: trace to 7 hours, sunniest at Belmullet, trace at Cork Airport

**Sunday 13th:** Very cold overnight with severe frost, some mist and freezing fog patches also. The fog lingered in some sheltered areas throughout the day. A dry, cold day elsewhere with sunny spells. Mist and fog became widespread again in the evening. Winds were light, east to northerly in direction.

Rainfall: nil

**Temperature:** max.1°C to 9°C, min. -4°C to 3°C, ground temperatures

down to -8°C at Carlow (Oak Park) and Mullingar

Sunshine: trace to 7 hours, sunniest at Knock Airport, trace in the east

**Monday 14th:** Cold overnight with widespread frost and fog. The day was mostly dry with occasional drizzle, however, outbreaks of more persistent rain developed in the west late in the evening. Mostly cloudy, some sunshine in the south and southwest. Winds were north or northwesterly in direction, generally light, but moderate in the extreme north.

Rainfall: nil to <1mm, heaviest at Knock Airport

Temperature: max. 5°C to 10°C, min. -3°C to 7°C, ground temperatures

below zero at all inland stations, down to -8°C at Knock Airport

Sunshine: nil to 5 hours, sunniest at Valentia

**Tuesday 15th:** A cloudy start to the day with patchy outbreaks of light rain or drizzle, gradually clearing from the north during the morning. Some showers developed in the evening, chiefly near the east and southeast coasts. Winds were light to moderate, north to northeasterly in direction.

Rainfall: nil to 9mm, heaviest at Johnstown Castle, nil at Malin Head Temperature: max. 7°C to 10°C, min. -1°C to 7°C, ground temperatures

down to -6°C at Gurteen

Sunshine: nil to 5 hours, sunniest at Knock Airport, nil at Casement Aerodrome

**Wednesday 16th:** Generally dry overnight with frost in places and mist also. Just a few showers in eastern areas. Sunny spells and scattered showers during the day with fog persisting in places. Showers continued in the early evening before dying out. Winds were light to moderate, northerly in direction.

Rainfall: nil to 3mm, heaviest at Belmullet, nil at Malin Head

**Temperature:** max. 5°C to 10°C, min. -3°C to 8°C, ground temperatures down

to -7°C at Gurteen

Sunshine: trace to 3 hours, sunniest at Cork Airport, trace at Shannon Airport

**Thursday 17th:** Some showers along the northwest and east coasts during the morning, while over the rest of the country it was dry with sunny spells. The showers continued along the east coast for the afternoon and evening, some of hail or light snow. Winds were northeasterly, light to moderate.

Rainfall: nil to 8mm, heaviest at Casement Aerodrome

Temperature: max. 4°C to 9° min. -2°C to 5°C, ground temperatures below zero

at all inland stations, down to -6°C at Gurteen

Sunshine: 1 to 7 hours, sunniest at Cork Airport, 1 hour at Malin Head

**Friday 18th:** An extremely cold day with temperatures barely above freezing in many places. Sunny in the south. During the afternoon a band of rain, sleet and snow moved slowly across Ulster and Leinster, but weakening as it moved southwards. Scattered snow showers during the late evening in Ulster. Winds were light, variable in direction.

Rainfall: nil to <1mm generally, 3mm at Malin Head, 2mm at Johnstown Castle Temperature: max. 0°C to 7°C, min. -6°C to 2°C, ground temperatures below zero at all stations apart from Malin Head, down to -11°C at Gurteen Sunshine: trace to 7 hours, sunniest at Cork Airport, trace at Belmullet

**Saturday 19th:** Another very cold day with some sunny spells, although generally overcast with showers. The showers were of rain, sleet and snow and moved southwards over the country during the day. Light variable winds increased during the day, strongest on northern coasts.

Rainfall: <1 to 6mm, heaviest at Valentia, <1mm at Cork Airport
Temperature: max. 3°C to 8°C, min -4°C to 1°C, ground temperatures
below zero at all stations, down to -9°C at Carlow (Oak Park)

Sunshine: <1 to 4 hours, sunniest at Cork Airport, <1 hour at Malin Head

**Sunday 20th:** Another bitterly cold day with a severe early frost. Remaining dry with sunny spells in parts of the south and east. Wintry showers, mainly in the north and west spread to north Leinster and west Munster for the rest of the day, heavy and thundery at times, with drifting snow caused by the strong northwesterly winds.

Rainfall: nil to 10mm, heaviest at Malin Head, nil at Dublin Airport
Temperature: max. 0°C to 6°C, min. -3°C to 1°C, ground temperatures below
zero at all stations apart from Malin Head, down to -8°C at Carlow (Oak Park)
Sunshine: <1 to 7 hours, sunniest at Cork Airport, <1 hour at Knock Airport

**Monday 21st:** A very cold day with patches of mist or freezing fog in parts. Wintry showers in Ulster, Connacht and west Munster. The showers were more isolated elsewhere with sunny spells. Winds were southwesterly, light to moderate, northwesterly fresh and gusty in the northwest.

Rainfall: nil to 4mm, heaviest at Malin Head, nil at Dublin Airport

Temperature: max. 1°C to 6°C, min. -5°C to 2°C, ground temperatures below

freezing at all stations apart from Malin Head, down to -10°C at Mullingar

Sunshine: nil to 7 hours, sunniest at Cork Airport, nil at Malin Head

**Tuesday 22nd:** Heavy wintry showers continued during the night in the west and northwest. Showers persisted across Ulster and on Atlantic coasts of Munster for much of the day. Cloudy in the west and north, sunny elsewhere. Winds were moderate northwesterly in the north, light westerly elsewhere.

Rainfall: nil to 3mm, heaviest at Knock Airport, nil in the east

**Temperature:** max. 1°C to 7°C, min. -6°C to 2°C, ground temperatures below freezing at all stations apart from Malin Head, down to -11°C at Mullingar **Sunshine:** trace to 6 hours, sunniest at Cork Airport, trace at Belmullet

**Wednesday 23rd:** Heavy wintry showers at first in Ulster, dying out during the early hours. Elsewhere it was generally dry and very cold inland with a widespread severe frost and freezing fog. Spells of sunshine in many areas. Rain, sleet or snow moved northwards from the southeast during the evening. Winds were very light and variable in direction throughout.

Rainfall: nil to 7mm, heaviest at Johnstown Castle

**Temperature:** max. -1°C to 5°C, min. -7°C to 0°C, ground temperatures

below zero at all stations, down to -11°C at Mullingar

Sunshine: nil to 6 hours, sunniest at Malin Head, nil at Cork Airport

**Thursday 24th:** Very cold overnight with a severe frost and freezing fog in places. Frost lasted through the morning, with mist in places. The afternoon was mainly dry with sunny spells in many parts. Very cold again by evening with frost setting in. Light variable winds throughout.

Rainfall: nil to trace

**Temperature:** max. -3°C to 5°C, min. -9°C to 0°C, ground temperatures below zero at all stations, down to -12°C at Knock Airport

Sunshine: 2 to 6 hours, sunniest in the west, 2 hours at Casement Aerodrome

**Friday 25th:** Very frosty overnight, a little milder in the southwest. Rain and some snow in the south and west by early morning. The rain and snow continued to move eastwards during the afternoon, bringing a rise in temperatures everywhere (see page 2). The rain cleared eastwards by early evening and clear spells developed with frost again setting in. Winds were light to moderate, variable.

Rainfall: 1 to 9mm, heaviest at Valentia, 1mm at Ballyhaise

Temperature: max. 1°C to 9°C, min. -10°C to -1°C, ground temperatures

below zero at all stations, down to -13°C at Mullingar **Sunshine:** nil to 2 hours, sunniest at Valentia

**Saturday 26th:** The day was a mixture of sunny spells and scattered showers, the showers heaviest in the northwest, with most sunshine in the east. Milder than recent days. During the evening another band of rain crossed the country from the west. Winds were variable, moderate to strong and gusty.

Rainfall: 1 to 21mm, heaviest at Belmullet, 1mm at Carlow (Oak Park)
Temperature: max. 2°C to 9°C, min. -3°C to 5°C, ground temperatures
below zero at all stations apart from Valentia, down to -7°C at Mullingar
Sunshine: nil to 5 hours, sunniest in the east, nil at Knock Airport

**Sunday 27th:** Another very cold day with scattered wintry showers and spells of sunshine. The showers were heaviest in the west, becoming dry in most parts by late evening. There was freezing fog in parts of the midlands during the evening. Winds were strong and gusty northwesterly, easing later.

Rainfall: nil to 5mm, heaviest at Belmullet, nil at Dublin Airport
Temperature: max. 3°C to 9°C, min. -4°C to 2°C, ground temperatures
below zero at stations, down to -8°C at Carlow (Oak Park)

Sunshine: 1 to 7 hours, sunniest at Cork Airport, 1 hour at Malin Head

**Monday 28th:** Bitterly cold overnight with freezing fog and widespread sharp to severe frost. In many areas the fog and frost only cleared for a short while in the afternoon. A generally dry day apart from wintry showers in the northwest. Very little sunshine. Rain in the southwest by evening. Winds were light northeasterly, increasing moderate to fresh and gusty in the south by evening. **Rainfall:** nil to 3mm, heaviest at Valentia

Temperature: max. 1°C to 8°C, min. -6°C to 5°C, ground temperatures below zero at all stations apart from Valentia, down to -11°C at Carlow (Oak Park)

Sunshine: nil to 1 hour, sunniest at Malin Head

**Tuesday 29th:** Rain in the south moved northwards over the country during the day, giving some very heavy falls, particularly in the south and falling as sleet or snow over high ground. Fresh to strong and gusty northeasterly winds in the south overnight moved northwards over the country during the day.

Rainfall: <1 to 38mm, heaviest at Valentia, <1mm at Malin Head

**Temperature:** max. 2°C to 6°C, min. 0°C to 4°C, ground temperatures down to

-1°C at Ballyhaise **Sunshine:** nil

**Wednesday 30th:** Another very wet day with rain affecting all areas, falling as sleet and snow on higher ground. As the day progressed, the rain or sleet turned to snow in parts of the midlands and on high ground. Very cold. Overcast throughout. Winds were generally strong east or northeasterly, somewhat lighter inland.

Rainfall: <1 to 40mm, heaviest at Casement Aerodrome, <1mm at Malin Head Temperature: max. 2 °C to 9°C, min. 0°C to 4°C, ground temperatures

below zero at Ballyhaise

Sunshine: nil

**Thursday 31st:** Rain and sleet in the southern half of the country continued to gradually clear southwards overnight and through the morning, finally clearing the south coast around noon. Some wintry showers along the east coast in the afternoon. A few sunny spells in the west and north, generally overcast elsewhere. Winds were strong northeasterly, becoming light by evening

Rainfall: nil to 9mm, heaviest at Roche's Point

Temperature: max. 2°C to 7°C, min. -4°C to 1°C, ground temperatures

below zero at all stations, down to -8°C at Gurteen

Sunshine: nil to 3 hours, sunniest at Knock Airport, nil at Valentia

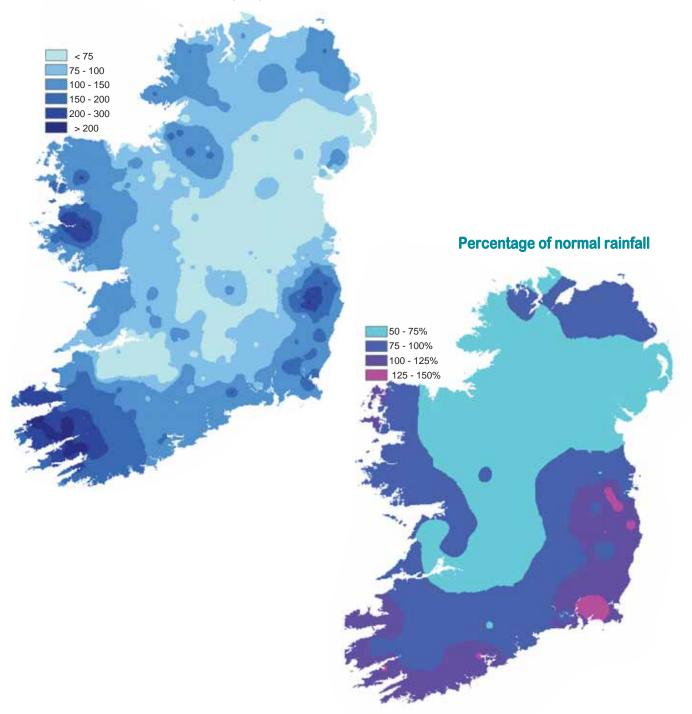
#### Dry over northern half, wet in southeast

December rainfall totals were near or below normal over most of the country, but they were higher than normal at many Leinster stations. Totals ranged from 49mm at Gurteen to 232mm at Delphi Lodge, Co. Mayo, with percentage of normal values between 55% at Malin Head and 149% at Johnstown Castle, where it was the wettest December since 1989. At a number of stations in the west and northwest it was the driest December for between 6 and 8 years, while it was the driest since 1996 at Knock Airport.

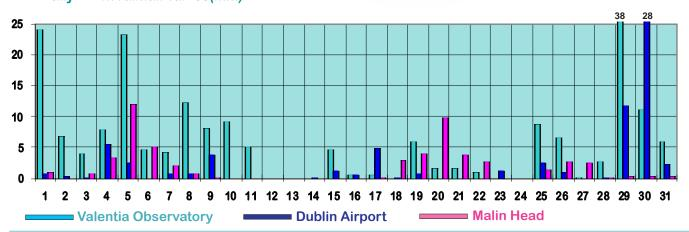
Heavy rain was recorded near the beginning and end of the month, but the period around mid-month was relatively dry. The wettest days were in the periods 4th to 7th and 29th to 30th, with the highest daily fall of 41.9mm at Cork Airport on the 30th. Two-day totals of over 50mm in many parts of the east and south between the 29th and 30th resulted in localised flooding; Casement Aerodrome's daily fall of 40.3mm up to midnight on the 30th was its highest for December since 1984. Most stations recorded a total of between 11 and 17 wetdays (days with 1mm or more of rainfall), slightly below the normal number for December of between 13 and 19 wetdays.

RAINFALL					Decem	ber 2009
Countril	Total	% of			Numbe	er of
County/		1961-90	Most	in	Raindays	
Station	(mm)	average	a day /		(>0.2mm)	
					<u>, , , , , , , , , , , , , , , , , , , </u>	, ,
CO. CARLOW						
CARLOW (OAK PARK)	73.7	87	16.3	4	21	14
CO. CAVAN				_		
BALLYHAISE	69.9	78	12.9	4	17	16
CAVAN LORETO COLLEGE	64.6		11.1	4	14	12
CO. CLARE						
SHANNON AIRPORT	70.4	71	17.0	29	20	17
CARRON	113.6	69	17.5	29	23	20
CO. CORK						
ROCHE'S POINT	117.5	114	24.6	30	18	15
FERMOY (MOOREPARK)	80.3	74	10.6	5	17	13
CORK AIRPORT	157.6	115	41.9	30	19	15
SHERKIN ISLAND	150.8	118	41.3	30	18	16
BALLINCURRIG (PEAFIELD)	142.9		33.6	30	19	17
CO. DONEGAL						
MALIN HEAD	57.0	55	12.7	4	19	13
GLENTIES HATCHERY	98.4	58	13.1	6	23	20
BALLYSHANNON (CATHLEEN'S FALL)	69.3	65	9.3	7	24	19
CO. DUBLIN	0.5.5	4.05	0.5.0	2.2		
DUBLIN (PHOENIX PARK)	85.7	105	25.0	30	19	11
DUBLIN AIRPORT	71.6	1.40	20.4	29	18	11
CASEMENT AERODROME	103.6	140 73	34.0	29 29	17 17	13
DUBLIN (MERRION SQUARE)  CO. GALWAY	53.0	/3	12.5	29	1/	10
GALWAY (UNIV.COLL.)	114.9	95	19.9	29	17	16
MAAM VALLEY	228.6	93	32.4	1	21	19
BALLYGAR	82.9	80	19.9	29	24	13
CO. KERRY	02.5	00	13.3	2,5		13
VALENTIA OBSERVATORY	186.4	117	28.4	29	24	23
ARDFERT (LISCAHANE)	139.5		29.2	29	24	22
CO. LIMERICK						
MOUNT RUSSELL	99.1		15.6	29	22	17
CO. MAYO						
BELMULLET	127.9	107	16.5	25	25	25
STRAIDE	85.3	66	13.8		20	18
KNOCK AIRPORT	75.0		7.9	30	23	19
DELPHI LODGE II	231.8		31.9	5	23	21
CO. MEATH						
WARRENSTOWN	66.7	74	17.5	4	18	8
CO. MONAGHAN						
CARRICKMACROSS (DUNOGE)	61.0	68	15.7	4	17	11
CO. OFFALY	76.0	0.6	10.6	2.0	1.5	1.0
DERRYGREENAGH	76.8	86	18.6	29	15	10
CO. SLIGO ARDTARMON	91.9		12.0	2	21	19
CO. TIPPERARY	91.9		12.0	2	21	19
GURTEEN	49.2		10.8	3.0		
FETHARD (PARSONSHILL)	86.8		20.6		19	15
CO. WATERFORD	33.0			1		10
WATERFORD (TYCOR)	100.3	95	17.7	29	16	14
DUNGARVAN (CARRIGLEA)	141.5		24.3		18	16
CO. WESTMEATH						-
MULLINGAR	74.2	80	23.8	29	16	12
CO. WEXFORD						
JOHNSTOWN CASTLE	164.5	149	26.7	29	21	19
JOHN F. KENNEDY PARK	138.9	132	27.6	30	17	14
CLONROCHE (KNOXTOWN)	173.5		30.0	29	22	15
	I		1			

#### Total rainfall (mm)



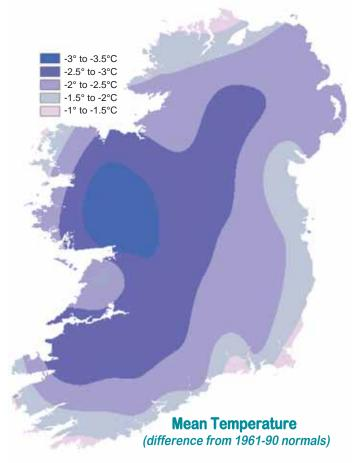
Daily 0-24h rainfall values (mm)



### Mild at first, very cold during second half

After mild weather during the early part of the month, the second half of December was exceptionally cold, bringing mean monthly air temperatures well below normal. Mean values ranged from 2.0°C at Ballyhaise to 6.3°C at Sherkin Island, Co. Cork, around two degrees below normal generally and more than three degrees lower than normal at some western stations. Over most of the country it was the coldest December for between 14 and 28 years, while Shannon Airport's mean value of 6.3°C was its lowest for December since 1950.

Temperatures were above normal during the first two weeks, by around two or three degrees on most days. The month's highest temperature, 13.9°C, was recorded at Dublin (Phoenix Park) on the 8th. Temperatures fell considerably after mid-month, leading to widespread frost and icy conditions. Both the lowest air and grass minimum temperature of the month were measured at Mullingar on the morning of the 25th, with values of -10.0 and -13.0°C respectively; these were the lowest December values at the station for 28 and 59 years.

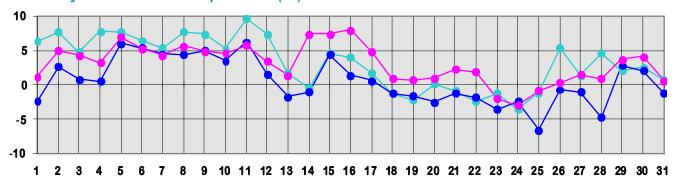


There was a total of between 22 and 26 ground frosts at most inland stations, well above the normal number for December of between 11 and 17.

Daily 0-24h maximum temperatures (°C)



Daily 0-24h minimum temperatures (°C)



Valentia Observatory

Dublin Airport

Malin Head

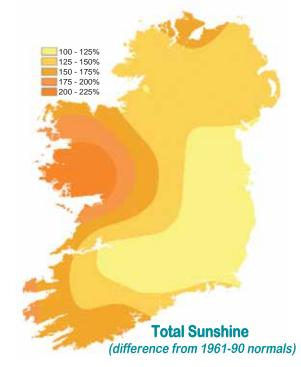
					0	С						
County/				deviation								
Station	Mean max.	Mean min.	from 19		Highe: max./da		Lowes min./da		Lowes grass mi		Days	with ground frost
	пах.	111111.	avei	aye	IIIax./ud	ile	IIIIII./Uc	116	grass iiii	II./uale	all llust (	ground frost
CO. CARLOW												
CARLOW (OAK PARK)	5.9	-0.2	2.9	-2.3	11.8	8	-4.9	23	-10.9	23	16	26
CO. CAVAN												
BALLYHAISE	5.0 5.6	-1.0	2.0		11.4 11.2	5		25	-12.8	25	16	22
CAVAN LORETO COLLEGE  CO. CLARE	5.6	-0.9	2.4		11.2	5	-7.1	25	-9.7	25	17	22
SHANNON AIRPORT	6.6	0.5	3.6	-2.7	12.4	8	-5.6	25 24	-7.5	29 28	14	21
CARRON	6.0	0.4	3.2	-2.0	11.4	8		25	-10.3	25	12	23
CO. CORK												
ROCHE'S POINT	7.8	3.1	5.5	-1.7	11.3	5	-1.3	21	-7.5	25	6	14
FERMOY (MOOREPARK)	7.0	-0.2	3.4	-2.4	12.0	8	-7.0	25	-8.2	25	16	23
CORK AIRPORT	6.4	1.4	3.9	-2.1	10.9	8	-2.7	21	-7.3	23	11	19
SHERKIN ISLAND	8.8	3.7	6.3	-1.3	12.4	8		22	-5.5	25	8	13
BALLINCURRIG (PEAFIELD)	6.9	0.3	3.6		11.5	8	-5.0	25	-5.2	25	12	17
CO. DONEGAL		0 0	F ^		10 -		2 2	0.4		0.5		1.0
MALIN HEAD GLENTIES HATCHERY	7.4 6.2	2.9	5.2 3.2	-1.1 -2.0	10.7 10.6	8 5	-3.0 -7.7	24 25	-10.0 -9.8	27 25	4 17	10 24
BALLYSHANNON(CATHLEEN'S FALL)	6.4	0.2	3.2	-2.0	10.6	5	-	25 25	-9.8	۵۵	17	24
CO. DUBLIN	0.4	0.7	3.0	-2.1	11.3	5	-4.0	25			11	
DUBLIN (PHOENIX PARK)	6.7	0.5	3.6	-1.7	13.9	8	-5.0	26	-8.0	23	14	23
DUBLIN AIRPORT	6.5	0.4	3.5		13.1	8		26 25	-10.0	25	14	18
CASEMENT AERODROME	6.4	0.1	3.3	-2.0	12.6	8		25	-11.8	25	15	22
DUBLIN (MERRION SQUARE)	7.4	2.3	4.9	-1.8	13.3	8	-3.4	26			7	
CO. GALWAY		0 17	2 1	2 0	10.0	0 11	6.0	0.0	11 0	0.5	1.0	0.6
GALWAY (UNIV.COLL.) MAAM VALLEY	6.8 7.8	-0.7 1.3	3.1 4.6	-3.2	12.0 12.8	8 11 8	-6.0 -6.8	28 24	-11.0 -10.2	25 24	19 13	26 22
BALLYGAR	5.7	-0.6	2.6		11.3	5		25	-10.2	25	13	23
CO. KERRY	5.7	0.0	2.0		11.5	5	7.5	23	10.0	23	17	23
VALENTIA OBSERVATORY	8.6	3.2	5.9	-1.7	12.6	8	-3.6	25	-10.0	24	9	15
ARDFERT (LISCAHANE)	6.9	0.9	3.9	-2.8	12.4	8	-4.9	18	-8.5	19	15	21
CO. LIMERICK												
MOUNT RUSSELL	6.4	1.1	3.8		11.8	8	-4.1	18	-8.8	18	13	21
CO. MAYO												
BELMULLET	7.8	2.4	5.1	-1.5	11.6	8	-2.7		-7.1		6	20
STRAIDE	6.1	-0.9	2.6	-3.1	11.4	5	-8.6			24 25	19	24
KNOCK AIRPORT DELPHI LODGE II	4.6 7.6	-0.3 1.8	2.2 4.7		9.9 12.2	5 8	-6.1 -5.0		-12.3 -8.8		13 9	19 19
CO. MEATH	7.0	1.0	4.7		12.2	0	-5.0	24	-0.0	24	9	19
WARRENSTOWN	6.1	-0.1	3.0	-2.0	12.3	8	-8.2	25	-11.1	25	15	25
CO. MONAGHAN						-						
CARRICKMACROSS (DUNOGE)	5.8	-1.2	2.3		11.4	5 8	-7.6	25	-7.9	25	17	23
CO. OFFALY												
DERRYGREENAGH	5.8	-1.4	2.2	-2.4	11.5	8	-7.8	25	-8.1	25	20	23
CO. SLIGO												
ARDTARMON	6.8	1.7	4.3		11.1	5	-4.3	24	-8.4	24 25	9	22
CO. TIPPERARY	_ ^				40 -			0.4		٥٦	<b>4</b> –	22
GURTEEN FETHARD (PARSONSHILL)	5.8	0.2	2.7		12.1 11.0	8 5	-6.6 -6.5		-11.6 -8.1		17 13	22 21
CO. WATERFORD	5.5	∪.∠	4.9		11.0	ن ا	-0.5	40	-0.1	۵۵	13	Z.1
WATERFORD (TYCOR)	7.6	1.8	4.7	-1.4	11.9	8	-4.1	21			10	
DUNGARVAN (CARRIGLEA)	7.5	0.6	4.1	-2.1	12.0	8	-6.5		-7.1	23 25	14	17
CO. WESTMEATH		-								-		
MULLINGAR	5.4	-1.1	2.2	-2.6	11.2	8	-10.0	25	-13.0	25	17	26
CO. WEXFORD												
JOHNSTOWN CASTLE	7.4	2.0	4.7	-1.4	11.6	8	-3.5		-8.5		11	16
JOHN F. KENNEDY PARK	6.7	0.8	3.8	-2.0	11.4	8		21 25	-7.2		14	23
CLONROCHE (KNOXTOWN)	6.6	-0.1	3.3		11.5	8	-6.0	23	-10.4	23	14	25

County/ Station	Daily mean (hours/day)				
CO. CAVAN					
CAVAN LORETO COLLEGE	1.04		14	4.1	3
CO. CLARE					
SHANNON AIRPORT	1.78	125	23	6.7	18
CO. CORK					
FERMOY (MOOREPARK)	1.62	123	21	6.2	18
CORK AIRPORT	2.61	167	33	7.2	18
SHERKIN ISLAND	2.08	155	26	5.4	18
BALLINCURRIG (PEAFIELD)	2.36			6.4	18 27
CO. DONEGAL					
MALIN HEAD	1.46	162	20	6.1	23
BALLYSHANNON(CATHLEEN'S FALL)	1.24	125	17	5.0	31
CO. DUBLIN					
DUBLIN AIRPORT	1.90	115	25	6.4	3
CASEMENT AERODROME	1.65	110	22	5.3	3
CO. GALWAY					
GALWAY (UNIV.COLL.)	2.54	217	33	6.8	15 16
CO. KERRY					
VALENTIA OBSERVATORY	2.12	181	27	6.4	18
CO. MAYO					
BELMULLET	1.81	168	24	6.6	12
STRAIDE	1.92			5.8	24
KNOCK AIRPORT	1.78			6.6	13
CO. WATERFORD					
DUNGARVAN (CARRIGLEA)	1.84	128	24	6.6	18 27
CO. WEXFORD					
JOHN F. KENNEDY PARK	1.79	123	23	5.4	27
CLONROCHE (KNOXTOWN)	2.05			6.8	3

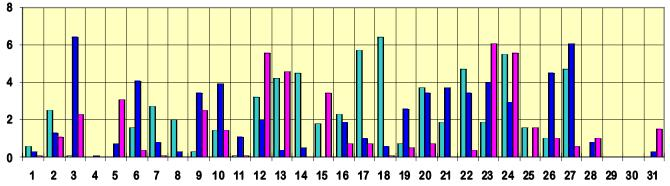
### Sunnier than normal, especially in west

Sunshine totals for December were above normal everywhere and were well above normal over the western half of the country. They ranged from 32 hours at Cavan (Loreto College) to 81 hours at Cork Airport, with percentage of normal values between 110% at Casement Aerodrome and 217% of normal at Galway (University College). At many western and southern stations it was the sunniest December since 2001.

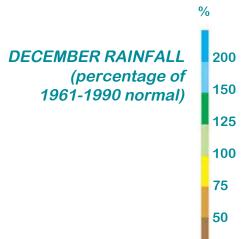
Sunshine distribution during the month varied widely across the country, but the sunniest days generally were the 3rd and 18th. The highest daily value, 7.2 hours, was recorded at Cork Airport on the 18th. Global solar radiation totals ranged from 113% of normal at Dublin Airport to 126% at Belmullet.

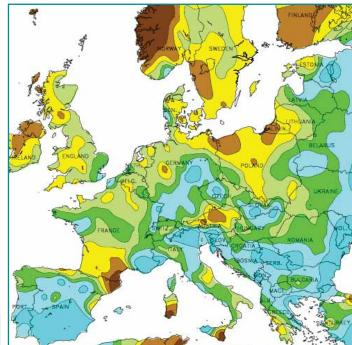


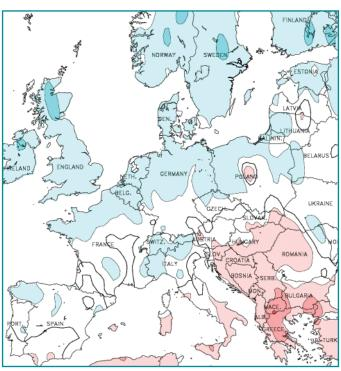
#### Daily sunshine values (hours)



°C







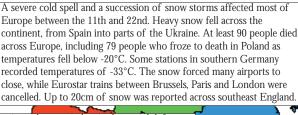
DECEMBER MEAN TEMPERATURE (difference from 1961-1990 normal)

> Data supplied by NOAA Climate Prediction Centre, US Department of Commerce

An exceptional snow storm affected the eastern U.S. between the 18th and 20th. The storm originated in the Gulf of Mexico and moved northwards along the eastern seaboard, bringing heavy snow from North Carolina to Massachusetts, resulting in closures of major airports, interstate highways and rail systems. Seven people were reported killed as up to 60cm of snow fell; this was the heaviest snow event on record during December in Washington, D.C.

Significant rainfall events on both the 4th and 9th caused widespread flooding and mudslides in southern Brazil, killing at least 26 people. Brazil's largest city, Sao Paulo, received 190mm on the 9th, representing half of its total average December precipitation; traffic was brought to a halt and the city's airports were forced to close.

Global weather highlights of the month



Persistent heavy rain late in the month left hundreds of homes flooded around Andalucia. The record rainfall, which brought over 400mm to many areas in under a week, caused dozens of rivers to burst their banks. The highest rainfall was at Grazalema, where 709mm fell between the 21st and 31st. In the same period, Algeciras recorded 400mm, while Torremolinos measured 322mm in under a week.

.3



Heavy rainfall- the remnants of tropical cyclone **Laurence**- led to flooding in parts of New South Wales between the 23rd and 27th, with some areas recording upwards of 200mm of rain. Australia's Bureau of Meteorology reported this to be the heaviest widespread rainfall for inland New South Wales in over a decade. The rain was welcome in many areas, as this region has been dealing with a multi-year drought.

# WETTER THAN NORMAL EVERYWHERE; MILD AND SUNNY

Annual rainfall totals were well above normal for the second successive year. They ranged from 918mm at Dublin Airport to 2175mm at Valentia Observatory, between 12% and 55% higher than the 30-year annual average amounts. Like the previous two years, the summer period of June to August was extremely wet, while November 2009 was the wettest November since records began at most stations and the wettest of any month on record in several places. Annual totals were the highest in over 50 years of record at both Mullingar and Johnstown Castle, while Valentia Observatory's total was its highest since observations began in the area in 1866, considerably higher than its previous highest total of 1923mm in 2002. The exceptionally heavy rainfall brought extensive flooding during the late summer and again during November, especially in the west and south. The driest months relative to normal were March and September, but the annual **number of raindays** (days with 0.2mm or more rainfall) was above normal everywhere, by between 10% and 20% generally; there were between 202 raindays at Casement Aerodrome and 272 at Valentia Observatory. Most stations measured their highest daily fall of the year during November, but there were also very heavy falls locally over short periods during the summer months, usually associated with thunderstorms.

Despite very cold weather at the end of the year, mean annual air temperatures were around half a degree above normal for the 1961-90 period at most stations. Mean values were close to those of 2008, but Valentia Observatory had its coolest year since 2002, while it was the coolest since 1996 at Cork Airport. Mean air temperatures for most months were slightly higher than normal, while values for January were near normal and December was colder than normal everywhere. The highest temperatures of the year were observed during early summer at most stations, with both Birr and Claremorris measuring 27.5°C on June 2nd. The lowest values were recorded during early January and late December. Mullingar's air and ground temperatures of -10.0°C and -13.0°C respectively on December 25th were the lowest at the station for almost 30 years. The total number of air frosts during the year of between 38 and 58 at inland stations was close to normal.

Annual sunshine totals were above normal everywhere, with Malin Head having its sunniest year since 1960. The sunniest months relative to normal were March, May and particularly June, which was the sunniest for over 50 years in places; August was the only relatively dull month generally. All stations measured their sunniest day of the year during June. Mean windspeeds for the year of between 7 and 12 knots generally (13 and 22km/h) were above normal and were the highest annual values for up to 15 years in places. Belmullet observed the highest gust of the year, 94 knots (174km/h) during a storm on January 17th, matching the previous highest gust at the station, recorded in January 1957.

	F	RAINF	ALL (m	m)	7	EMPER/	ATURE (	(°C)	S	UNSH	INE (HC	ours)	No. of days with:						
County/ Station	Total	% of average	Mos amount	t in a day t date(s)	Mean	diff. from average	Ex Highest	tremes Lowest	Daily mean	% of average	Mosi amount	in a day date(s)	Rain	Snow	Air frost	Hail	Thunder	Fog	Gale gusts
CO. CARLOW																			
Carlow (Oak Park)	1124.1	143	32.1	19 Nov	9.8	+0.4	26.8	-7.0					217		47				30
CO. CAVAN																			
Ballyhaise	1167.9	126	43.3	19 Nov	9.4		26.5	-9.7					243		46				20
CO. CLARE																			
Shannon Airport	1165.7	127	26.7	19 Nov	10.7	+0.6	26.9	-5.6	4.02	110	15.3	4 Jun	236	9	27	9	2	28	51
CO. CORK																			
Cork Airport	1578.5			19 Nov	9.6	+0.1	23.8	-3.3	4.24	108	15.5	1 Jun			26	5	1 1	00	66
Roche's Point	1166.4	125	39.0	30 Jan	10.6	+0.3	23.2	-1.6					215		12				95
CO. DONEGAL																			
Malin Head	1171.7	112	38.1	16 Nov	10.2	+0.8	24.4	-3.0	4.13	117	15.2	24 Jun	246	25	8	38	11	8	151
CO. DUBLIN				1												_			
Dublin Airport	917.7		42.4	2 Jul	9.7	2 -	24.5	-6.6	4.28	107		24 Jun				5	-		72
Casement Aerodrome	925.5	127	44.7	6 Jun	9.8	+0.5	24.9	-8.3	4.09	107	16.0	24 Jun	202	21	38	15	4	18	74
CO. KERRY	0154 0	1.55	F0 4	10 37	11 1	. 0 - 5	06.1	2.6	2 62	100	15 4	1 7	0.70		1.0	2.0	_	-	0.6
Valentia Observatory CO. MAYO	2174.9	155	50.4	19 Nov	11.1	+0.5	26.1	-3.6	3.63	102	15.4	1 Jun	272	4	13	30	5	7	86
Belmullet	1326.3	120	25.7	7 Apr	10.6	+0.6	23.9	-2.7	4.15	112	15.0	4 Jun	274	2.5	1 5	54	1.0	0	149
Knock Airport	1436.5		30.6	7 Apr 16 Nov	8.8	+0.6	25.2	-6.1	3.64		15.7	3 Jun					4 1		-
CO. TIPPERARY	1430.3		30.0	TO MOV	0.0		23.2	-0.1	3.04	102	13.7	3 UUII	211	34	42	12	4 1	40	/ 1
Gurteen	1076.8		30 0	30 Jan	9.6		26.6	-6.6					235		41				25
CO. WESTMEATH	1070.0		30.0	Jo Jan	5.0		20.0	0.0					233		41				23
Mullingar	1177.5	126	32.4	23 Jul	9.4	+0.6	26.6	-10.0					243		53				7
CO. WEXFORD			32.1				20.0	20.0											
Johnstown Castle	1452.6	144	44.3	6 Oct	10.2	+0.6	24.2	-4.1					224		26				25